



Bee2Fire Detection

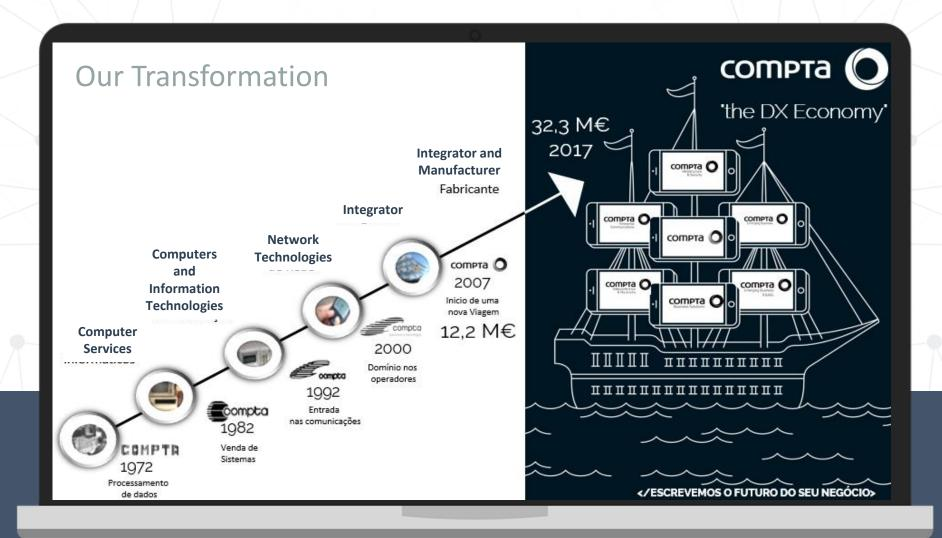
Pedro Vieira

Director at Compta - Smart Devices Division Assistant Professor at Nova University of Lisbon

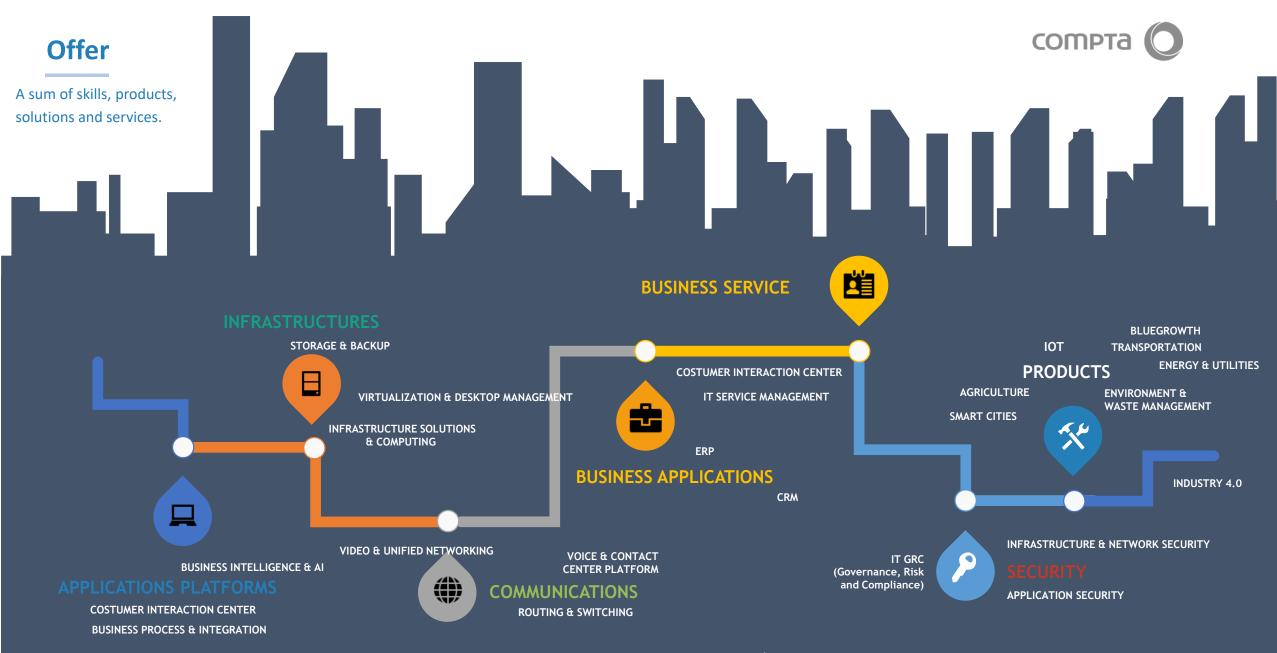
46 Years in the Market

сотрта

Technology is with us!



WE ARE WRITING OUR SUCCESS WITH THE SUCCESS OF OUR COSTUMERS











Wildland fires – A Worldwide Problem

- Every year wildland fires are responsible for the loss of human lives, environment and economic damage
- The mitigation of this problem depends of different players, from governmental agencies, private companies and individuals.
 - Forest management
 - Risk assessment
 - Early detection
 - Decision support tools
 - Field infrastructure
 - Personal trained and equipped





Wildland fires – A Worldwide Problem

- Every year wildland fires are responsible for the loss of human lives, environment and economic damage
- The mitigation of this problem depends of different players, from governmental agencies, private companies and individuals.
 - Forest management
 - Risk assessment
 - Early detection
 - Decision support tools
 - Field infrastructure
 - Personal trained and equipped





01 FIRE DETECTION

- » AUTOMATIC
- » 365X24
- » LOW RATE OF FALSE ALARMS



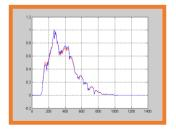
02 SURVEILLANCE

- » INSPECTION
- » **360**ª
- » OPTICAL





THREE DETECTION TECHNOLOGIES (PATENTED)



 Optical Spectrometry: detects smoke from fires up to 15km away through comparative analysis of sunlight spectra



Thermal: detects fires up to 2km away through space-time temperature analysis



Image: detects fire, up to 15 km, through visual recognition algorithms.







Always Looking for New Solutions

- Through
 - Inhouse research & development
 - Through partnerships with significant players
- IBM Watson contest
 - IBM Weather company for a better risk and fire behaviour assessment
 - IBM Watson Visual Recognition as a tool to integrate deep learning in the wildland fires early detection



Global Champion of IBM Watson Build 2018





The Solution



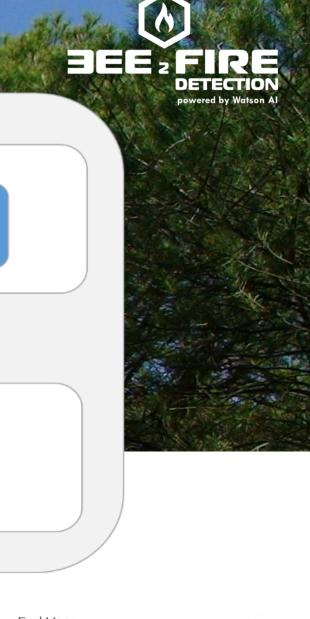
1) Predicts: constantly measures the "Fire Danger Level Forecast", powered by IBM Weather Company

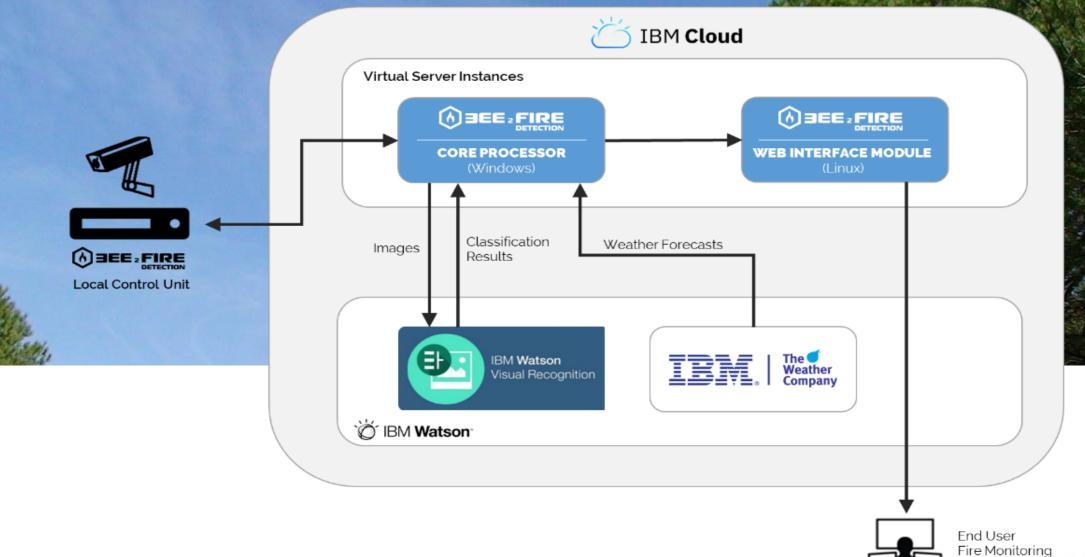
2) Detects: early Fire Detection powered by IBM Watson Al Visual Recognition.

3) Recommends: estimates the fire propagation over the terrain and suggests where and how to act first.



Architecture





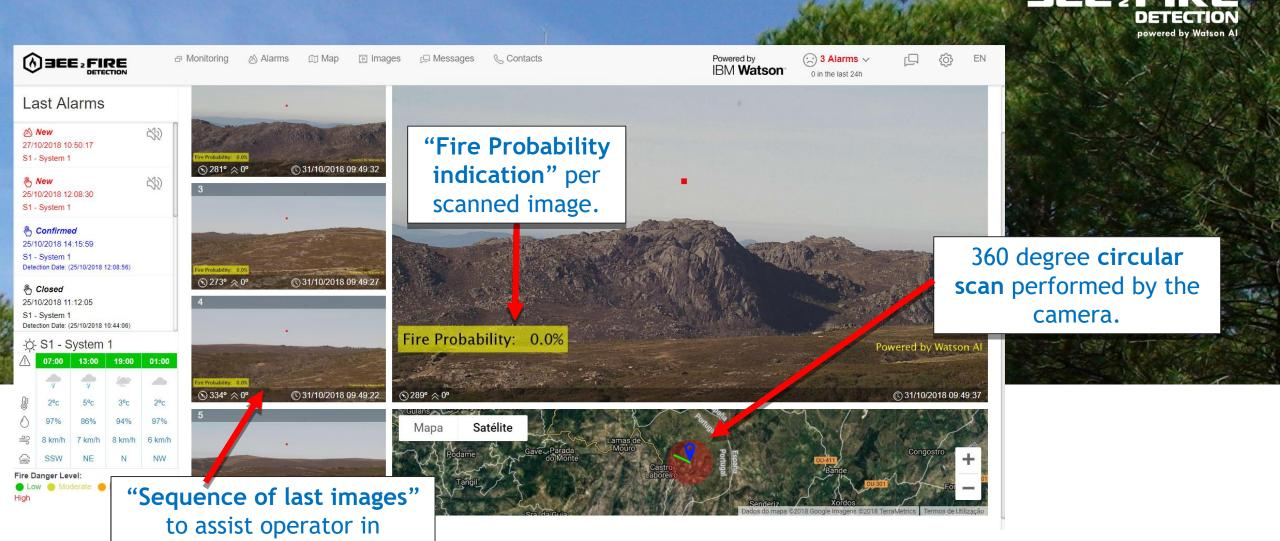
System Access





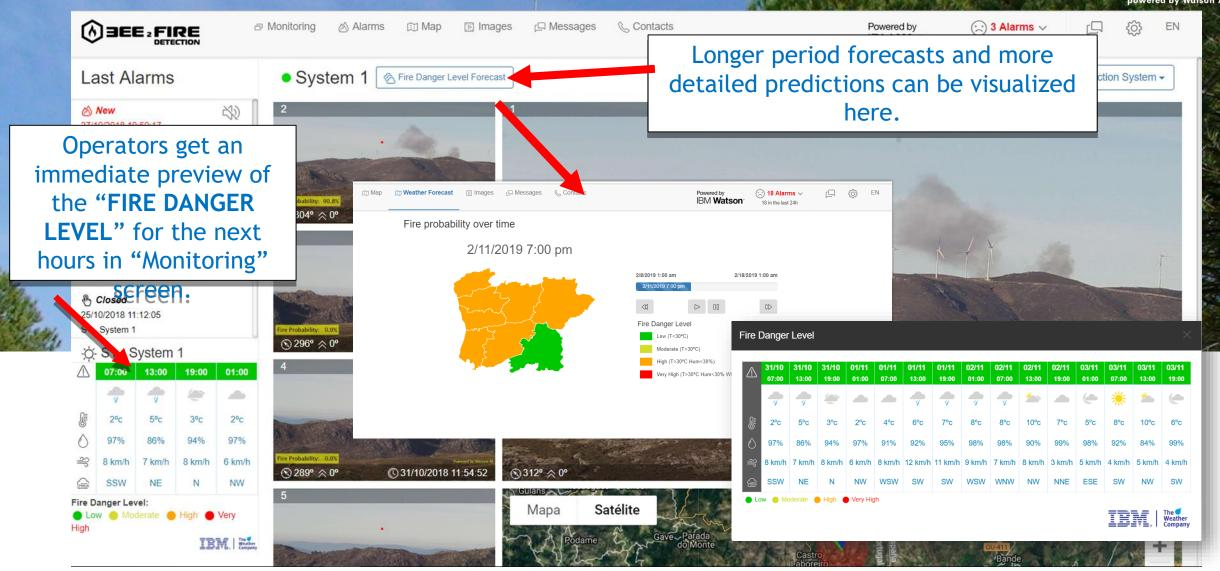
Operator Screen

decision making

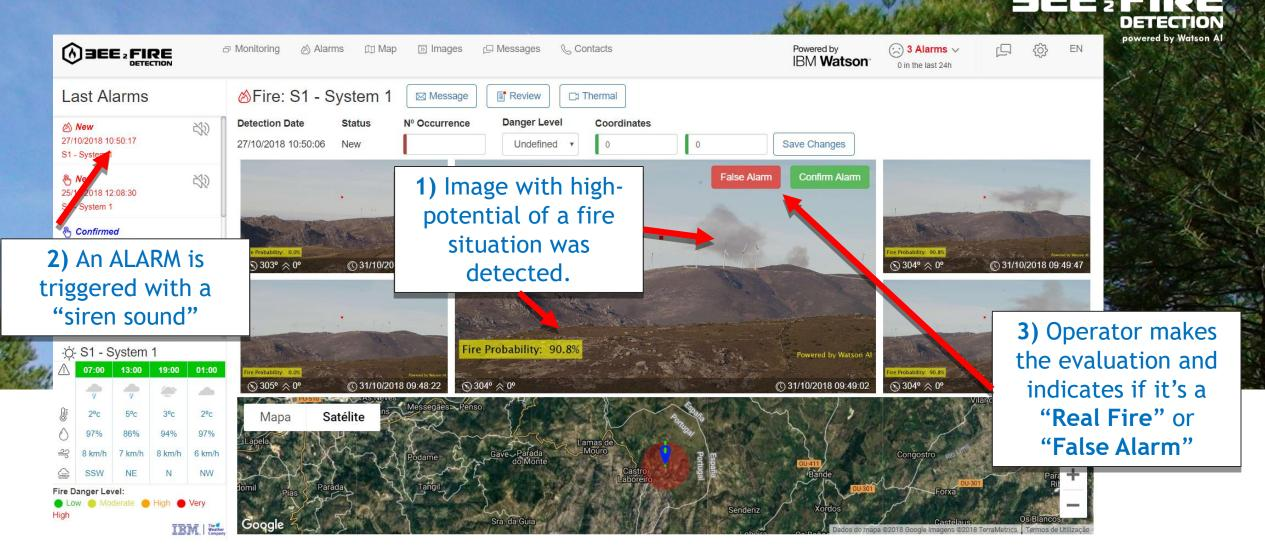


Prediction

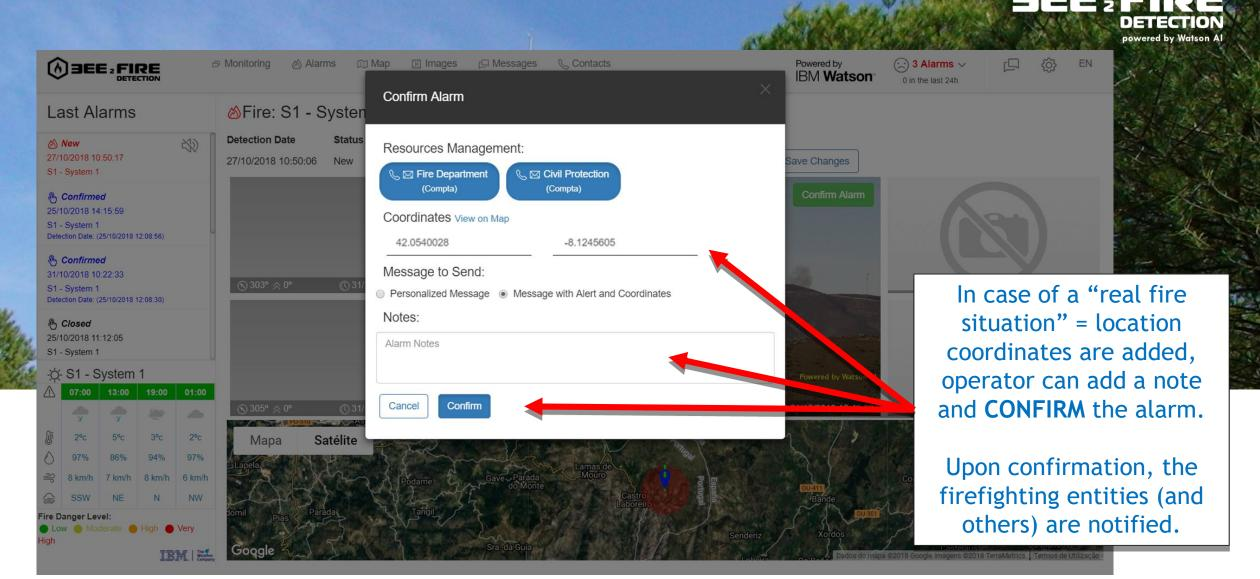




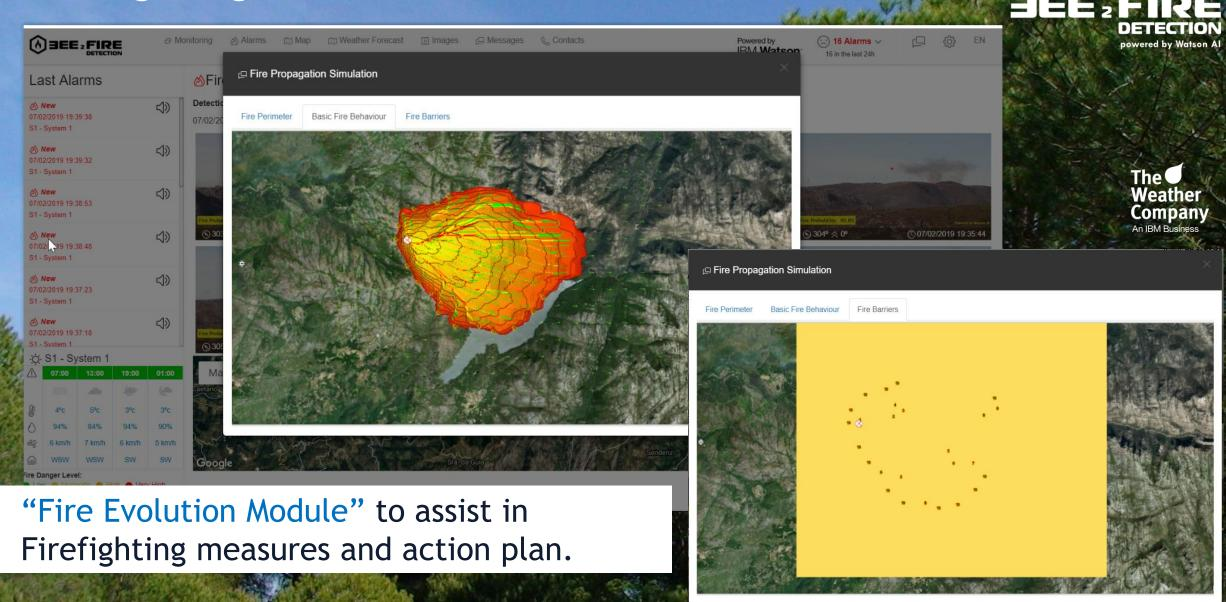
Detection



Detection - Fire Confirmation



Firefighting Assistance (add-on module)



Roadmap (v2.0 additional modules)





"Drone Assistant Module" to provide additional data for "decision-making" support





Unique & Innovative Proposition

Available "as-a-service", capable of integrating existing standard HD cameras and consequently reducing costs and time of deployment.

Fast and accurate detection with expected very low rates of false alarms via Watson AI Visual Recognition and with very low dependency of human subjectivity, visual acuity, and fatigue.

Constantly evolves: self-learning capabilities, constantly improving its accuracy as the number of "fire"/"non-fire" situations occur.

Go-to-Market



Target Customers:

1) Municipalities, Counties, Local Government

- Forest Protection, Civil Protection
- Natural Parks Protection
- Wildlife and Ecosystem protection entities

2) Forest Related Industries:

- Celluloses, Pulp and Paper industry
- Rubber, Cork, Wood Producers
- Large Agricultural Plantations
- Mining Industry

3) Industrial yards with highly inflammable materials:

- Lumber yards
- Tyre yards
- Waste treatment yards and landfills
- Chemical plants







Thank you

Pedro Vieira – pedro.vieira@compta.pt